

## **Back From the Brink**

Reclaiming the Antoine Corridor and the Development of Problem Oriented Policing within the Houston Police Department



#### The Problem





FROM THIS

to

**THIS** 

#### **Dangerous Apartments Visited**

Monday, June 2, 2008 Open Houses in Candlewood Glen www.swamplot.com

Chronicle reporter Matt Stiles continues his tour of substandard Houston apartments, stopping this week for a visit at the 172-unit Candlewood Glen Apartments, near the 5400 block of DeSoto:

Now, only about 12 units remain legally occupied, and the management office is shuttered. Rotting trash sits in piles. Copper pipes and air conditioners' coils have been ripped on a mass scale from burglarized units. The swimming pool is filled with water the color of crude oil......

# The media reported what officers on the street already knew

#### Residents beg city to bulldoze shuttered Houston condos

Residents beg city to bulldoze shuttered condo complex They say the apartments fuel crime in N.W. Houston CAROLYN FEIBEL Houston Chronicle

Published 5:30 a.m., Wednesday, August 13, 2008
Desperate residents who live near a shuttered condo complex in northwest Houston thronged a City Council meeting
Tuesday, begging the mayor to bulldoze the empty buildings.
Candlelight Trails, at 5626 <u>De Soto</u>, is a pretty name, but the property has become nightmarish, the neighbors said. Although the property is fenced off, criminals, squatters and drug addicts haunt the buildings, they said.

The city closed the 240-unit development last August, citing myriad dangers, such as exposed wires, broken glass and broken sprinklers.

Mayor <u>Bill White</u> appeared to support demolition but said it would be a long and legally difficult process because there are multiple owners of the units.

#### Crime Tracker finds Houston's deadliest street

er 18, 2006

By Andy Cerota

(9/18/06 - KTRK/HOUSTON) (KTRK) -- A mother is heartbroken -- her son is one of six people killed on the same street, in just the past six months. It's an area of town that's quickly become one of Houston's most dangerous. Residents there aren't the only ones worried -- so are the police. Our Crime Tracker showed a half-mile area in northwest Houston is seeing a dramatic rise in all types of crime.

Michelle Harris said, "I don't go out at night at all. I don't even go to the store -- nowhere."

Two months ago, Michelle Harris' 15-year-old son Christopher was shot and killed outside a northwest Houston convenience store.

She said, "It's a hard pill to swallow, when a person loses their child. It's a hard pill to swallow."

It's even harder for the Harris family. They are evacuees who escaped New Orleans only to end up in one of Houston's most dangerous neighborhoods.

Christopher's murder was not an isolated incident. Using our exclusive Crime Tracker we can show you that in one quarter mile stretch of DeSoto, there have been six murders so far this year. That number goes up to seven if you include the one that occurred on the 3300 block of DeSoto -- three quarters of a mile away.......





#### Antoine Project Area



Created by: D. A. Jones



#### Historical Approach from HPD

- Fish the "Honey Holes"- Stat driven
- Saturate the area with more patrols
- \$100,000.00 per month in overtime





## **Scanning**

- Economic Downturn of the 80's loss in oil jobs
- Vacant Apartments
- "Affordable Housing"
- Influx of lower economic students in schools
- Residents fled, selling houses just to get out






#### What's Left Over?

Food Desert

Good Businesses
 leave the area

Predatory Businesses

Predatory Renting
 Practices



#### The Levee Breaks



- Katrina
- Astrodome
- FEMA

#### Ţ

#### New Orleans vs. Houston



Eight gang members from New Orleans are arrested in connection with 11 murders in the Houston area.



## <u>Analysis</u>


- No zoning in Houston
- Reacted to symptoms of problems not root causes
- DRT dealt with small complaints and nuisance issues
- Neglected properties had become a haven for criminals
- Crime Analysis pointed directly to apartments as the cause of crime.



#### Recipe for Disaster

- Incorporate property
- + Defer maintenance
- + Collect HUD/ Section 8 voucher \$\$\$
- + Pocket FEMA money
- + Get loans for property from bank
- + Declare bankruptcy

= SLUMLORD!!!!

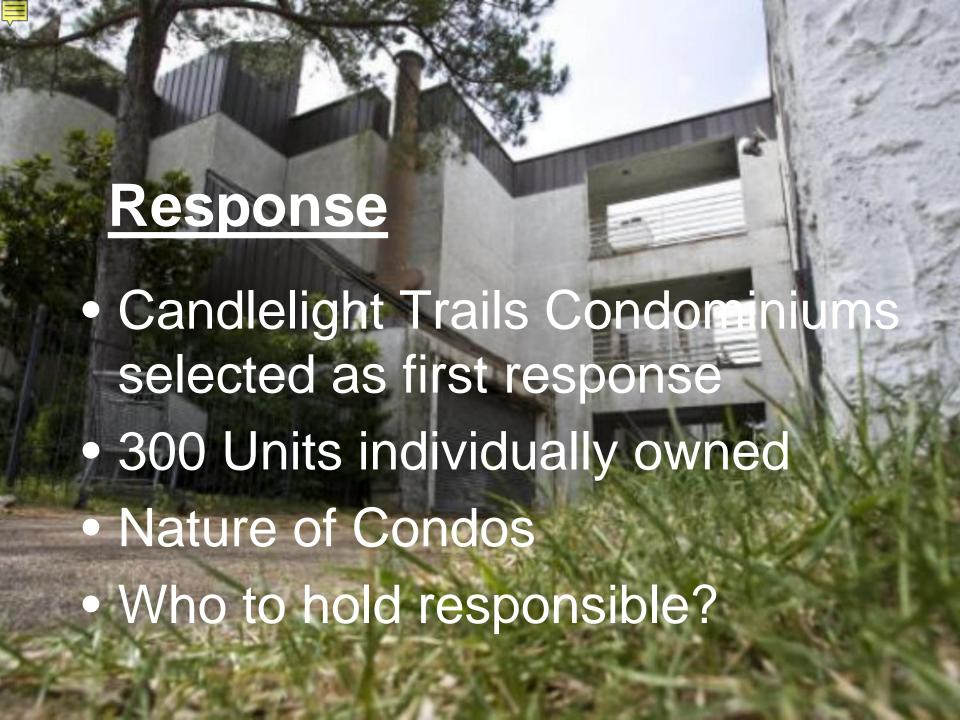


"You will never find a more wretched hive of scum and villainy"




## **Tenant Screening**











## HB 3128, 81<sup>st</sup> Session Texas Legislature

The bill by Rep. <u>Sylvester Turner</u>, D-Houston, applies only to Houston. It requires every condo development to maintain a registered agent to accept service of legal papers; if any development fails to do so, the Texas secretary of state automatically becomes the agent.



## Mayor Drives the Bulldozer






#### The Dominoes Fall

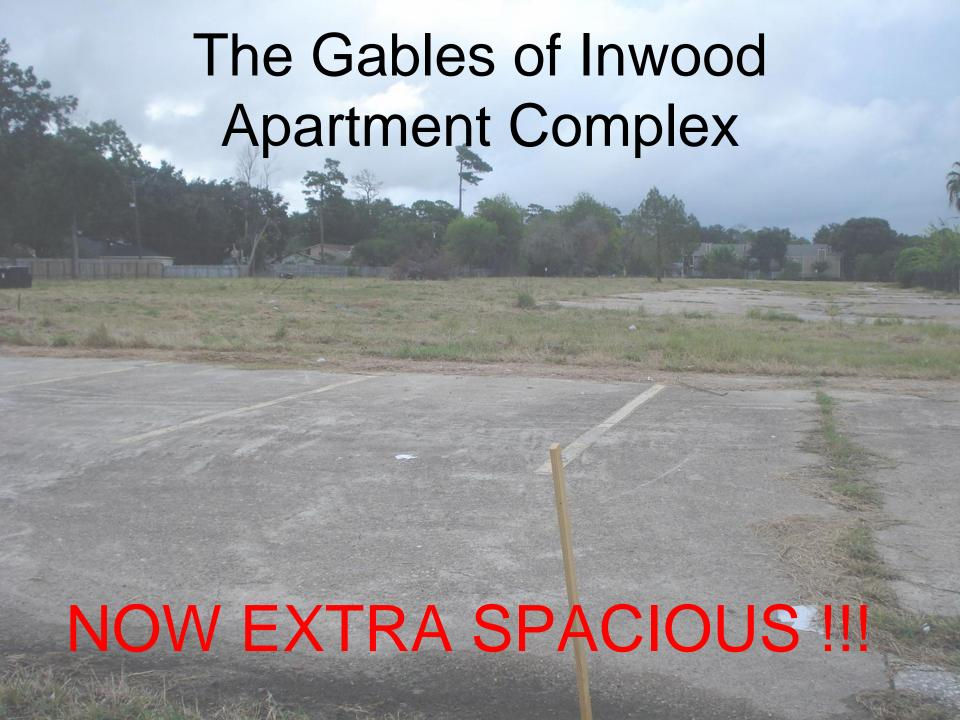


- Candle Light Trls.
- Oak Brook Apts.
- The Gables



Parking Lots







## **Problems in the Courts**

Backlog of cases

Time it takes to prosecute

Creation of new Impact Court

#### Administrative Violations

 Sections 54.043 and 54.044 of the Texas Local Government Code allow the City to adopt a procedure for an administrative adjudication hearing under which administrative penalties may be imposed for violation of an ordinance outlined in Chapter 10 of the Code of Ordinances, Houston, Texas.



#### Other Unit Contributions

- Tactical Units Enforce Trespass Affidavits and clean up street corners
- Gang Unit Document Gang Members
- Warrant Execution Team Target the repeat offenders with outstanding warrants
- Narc Conduct buy/ bust operations
- Vice Target prostitutes and convenience stores
- Public Works Conduct building code inspections



#### Community Involvement

- Near Northwest Management District
- Forest West HOA
- Antoine Forest Estates HOA
- Positive Interaction Program (P.I.P.)
- City Council Members including "at large" positions
- Mayor's Office
- State Representative Sylvester Turner

#### Redevelopment

- Houston- Galveston Area Council
- Livable Centers Study



















Demolished & Condemned Properties

County Flood Control Property

Under-Used Commercial Strip Centers






### Lone Star College





#### Rebranding













#### Affordable Housing

- Community Development Block Grants (CDGB)
- 3 Apartment Complexes for 1150 Units total
- Families moved in













## **CPTED**

- All apartments
   were renovated
   with CPTED as a
   primary concern
- Cameras
- Fencing
- Landscaping
- Lighting



# Assessment

- 69.7 % Decrease in violent crime
- 57 % decrease in Part I overall
- 62 % decrease in Narcotics

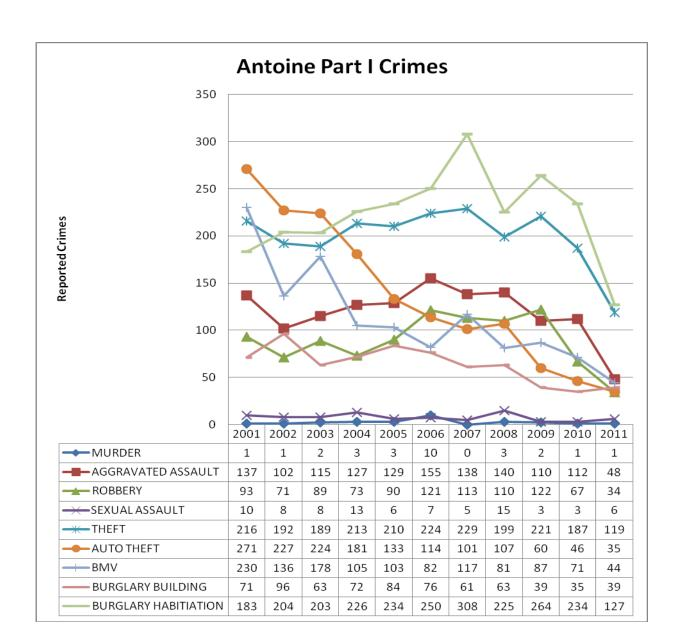
#### Antoine Corridor Part I Crimes by Year

	2001	2002	2003	2004	2005	2006	2007	2008	2009	2010	2011	TOTAL
MUDDED	4	4	2	,	2	10	0	,	,	4	4	27
MURDER	1	1	2	3	3	10	0	3	2	1	1	27
AGGRAVATED												
ASSAULT	137	102	115	127	129	155	138	140	110	112	48	1313
ROBBERY	93	71	89	73	90	121	113	110	122	67	34	983
SEXUAL ASSAULT	10	8	8	13	6	7	5	15	3	3	6	84
THEFT	216	192	189	213	210	224	229	199	221	187	119	2199
AUTO THEFT	271	227	224	181	133	114	101	107	60	46	35	1499
BMV	230	136	178	105	103	82	117	81	87	71	44	1234
BURGLARY BUILDING	71	96	63	72	84	76	61	63	39	35	39	699
BURGLARY												
HABITIATION	183	204	203	226	234	250	308	225	264	234	127	2458
TOTALS	1212	1037	1071	1013	992	1039	1072	943	908	756	453	10496

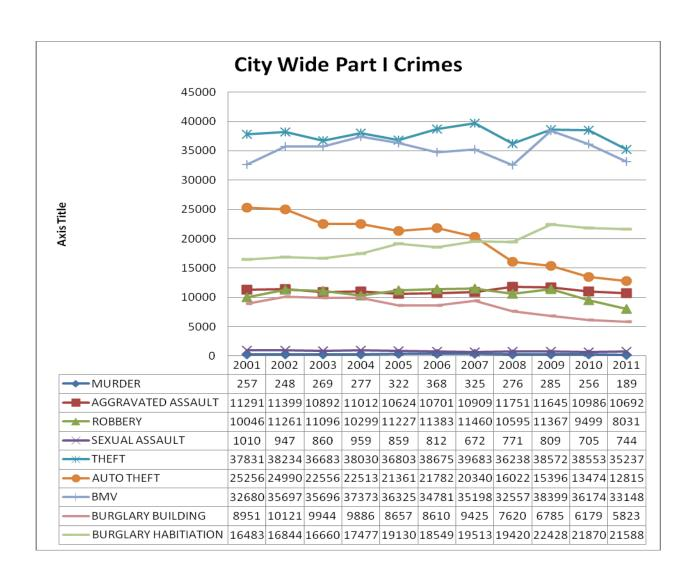
#### City-Wide Part I Crimes by Year

											2011
	2001	2002	2003	2004	2005	2006	2007	2008	2009	2010	2011
MURDER	257	248	269	277	322	368	325	276	285	256	189
AGGRAVATED											
ASSAULT	11291	11399	10892	11012	10624	10701	10909	11751	11645	10986	10692
ROBBERY	10046	11261	11096	10299	11227	11383	11460	10595	11367	9499	8031
SEXUAL ASSAULT	1010	947	860	959	859	812	672	771	809	705	744
THEFT	37831	38234	36683	38030	36803	38675	39683	36238	38572	38553	35237
AUTO THEFT	25256	24990	22556	22513	21361	21782	20340	16022	15396	13474	12815
BMV	32680	35697	35696	37373	36325	34781	35198	32557	38399	36174	33148
BURGLARY BUILDING	8951	10121	9944	9886	8657	8610	9425	7620	6785	6179	5823
BURGLARY											
HABITIATION	16483	16844	16660	17477	19130	18549	19513	19420	22428	21870	21588
CITY TOTALS	143805	149741	144656	147826	145308	145661	147525	135250	145686	137696	128267

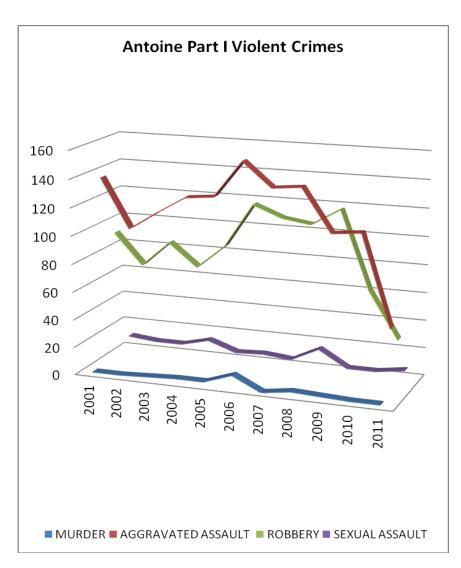
## **Antoine Part I Crimes**

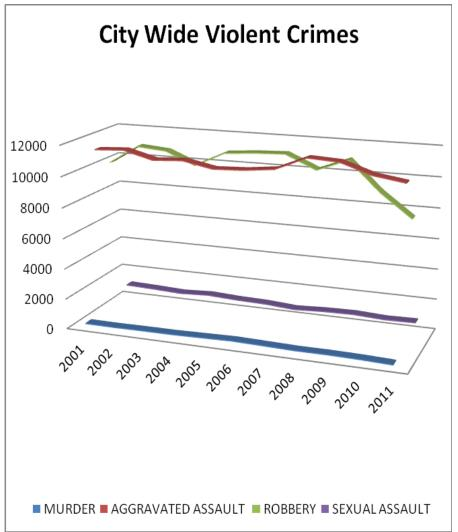


## City Wide Part I Crime

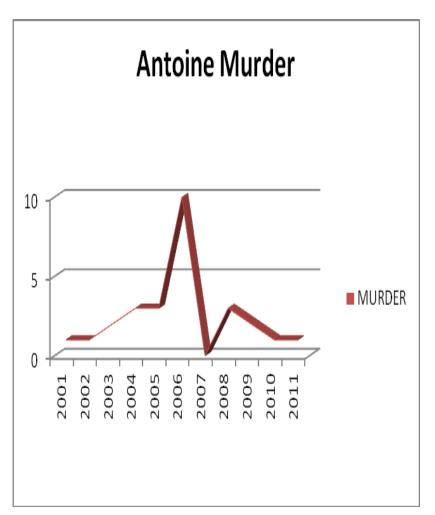


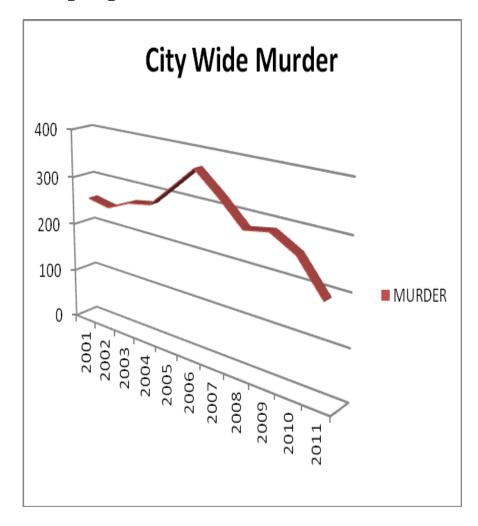
## The Trends are Obvious





# Guess Which Year Katrina Happened







## Displacement vs Dispersement



# **New Partnerships**

























### **HPD Outcomes**

- Developed P.O.P. strategies in Houston
- Spread to the rest of HPD
- New Tools
- New partnerships
- Greater Community involvement
- Significant Crime Reduction
- Reduced Calls for Service

#### For More Information Contact:

Officer Ryan Watson
Asst. City Wide DRT Coordinator
ryan.watson@houstonpolice.org

